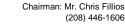
### http://www.kcgov.us/

Kootenai County dba Kootenai County Citylink North

2019 Annual Agency Profile

451 North Government Way P.O. Box 9000

Coeur d'Alene, ID 83816-9000



#### **General Information Financial Information** Urbanized Area (UZA) Statistics - 2010 Census Sources of Operating Funds Expended **Operating Funding Sources Capital Funding Sources** Coeur d'Alene, ID

**Service Area Statistics** 

32 Square Miles

47 Square Miles

98,378 Population

75,423 Population

**Service Consumption** 

17,801 Annual Unlinked Trips (UPT)

304 Pop. Rank out of 498 UZAs

Service Supplied

96,363 Annual Vehicle Revenue Miles (VRM)

6,141 Annual Vehicle Revenue Hours (VRH)

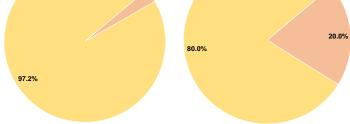
**Database Information** 

NTDID: 00055

Reporter Type: Reduced Reporter







# **Modal Characteristics**

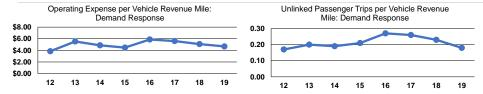
## **Operation Characteristics**

**Vehicles Operated** at Maximum Service

	Uses of Uses of										
	Directly	Purchased	Operating	Fare	Capital	Annual	Annual Vehicle	Annual Vehicle	Average Fleet Age		
Mode	Operated	Transportation	Expenses	Revenues	Funds	Unlinked Trips	Revenue Miles	Revenue Hours	in Years <sup>a</sup>		
Demand Response	-	4	\$450,684	\$0	\$2,221,194	17,801	96,363	6,141	3.0		
Total	-	4	\$450.684	\$0	\$2,221,194	17.801	96.363	6.141			

### **Performance Measures**

	Service Ef	ticiency		Service Effectiveness				
				Operating Expenses				
	Operating Expenses per	Operating Expenses per		per Unlinked	Unlinked Trips per	Unlinked Trips per		
Mode	Vehicle Revenue Mile	Vehicle Revenue Hour	Mode	Passenger Trip	Vehicle Revenue Mile	Vehicle Revenue Hour		
Demand Response	\$4.68	\$73.39	Demand Response	\$25.32	0.2	2.9		
Total	\$4.68	\$73.39	Total	\$25.32	0.2	2.9		



### Notes:

<sup>a</sup>Demand Response - Taxi (DT) and non-dedicated fleets do not report fleet age data.