City of Dania Beach

100 W. Dania Beach Boulevard Dania Beach, FL 33004

2018 Annual Agency Profile



Urbanized Area (UZA) Statistics - 2010 Census

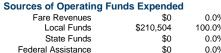
Miami, FL

1,239 Square Miles

5,502,379 Population

4 Pop. Rank out of 498 UZAs

Financial Information



Other Funds \$0 **Total Operating Funds Expended** \$210,504



Service Effectiveness



Service Area Statistics

8 Square Miles 31,446 Population

Service Consumption

39,371 Annual Unlinked Trips (UPT)

Service Supplied

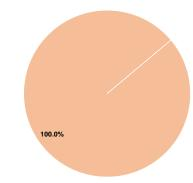
65,724 Annual Vehicle Revenue Miles (VRM) 5,330 Annual Vehicle Revenue Hours (VRH)

NTDID: 40261

Reporter Type: Reduced Reporter

Sources of Capital Funds Expended

Fare Revenues Local Funds \$0 State Funds \$0 Federal Assistance \$0 Other Funds \$0 **Total Capital Funds Expended** \$0



Database Information

Operation Characteristics

Vehicles Operated at Maximum Service

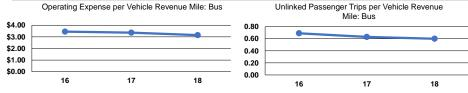
Uses of Directly Purchased Operating Fare Capital Annual Annual Vehicle **Annual Vehicle** Average Fleet Age Operated Expenses Revenues **Funds Unlinked Trips** Revenue Miles in Yearsa Mode Transportation **Revenue Hours** \$207,004 \$0 \$0 39,371 65,724 5,330 Bus 2 4.5 5.330 \$207,004 \$0 39,371 65,724 Total 2 \$0

Modal Characteristics

Performance Measures

Service Efficiency

				Operating Expenses		
	Operating Expenses per	Operating Expenses per		per Unlinked	Unlinked Trips per	Unlinked Trips per
Mode	Vehicle Revenue Mile	Vehicle Revenue Hour	Mode	Passenger Trip	Vehicle Revenue Mile	Vehicle Revenue Hour
Bus	\$3.15	\$38.84	Bus	\$5.26	0.6	7.4
Total	\$3.15	\$38.84	Total	\$5.26	0.6	7.4



Notes:

^aDemand Response - Taxi (DT) and non-dedicated fleets do not report fleet age data.